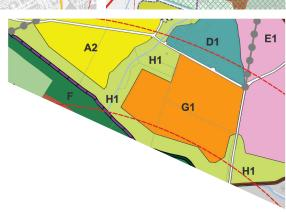


Appendix A: Maps (Part 1)

Aguisín A: Léarscáileanna (Cuid 1)



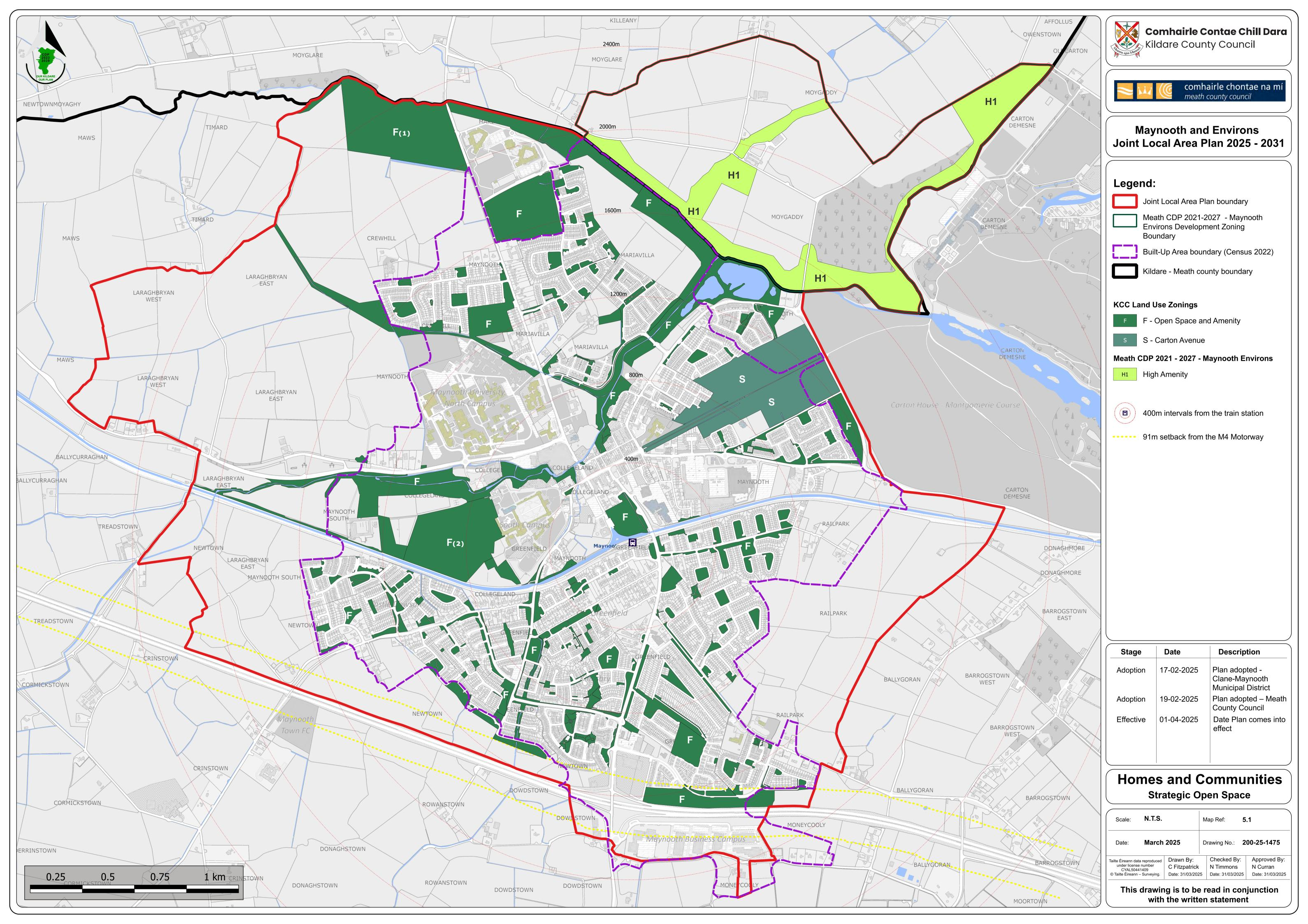


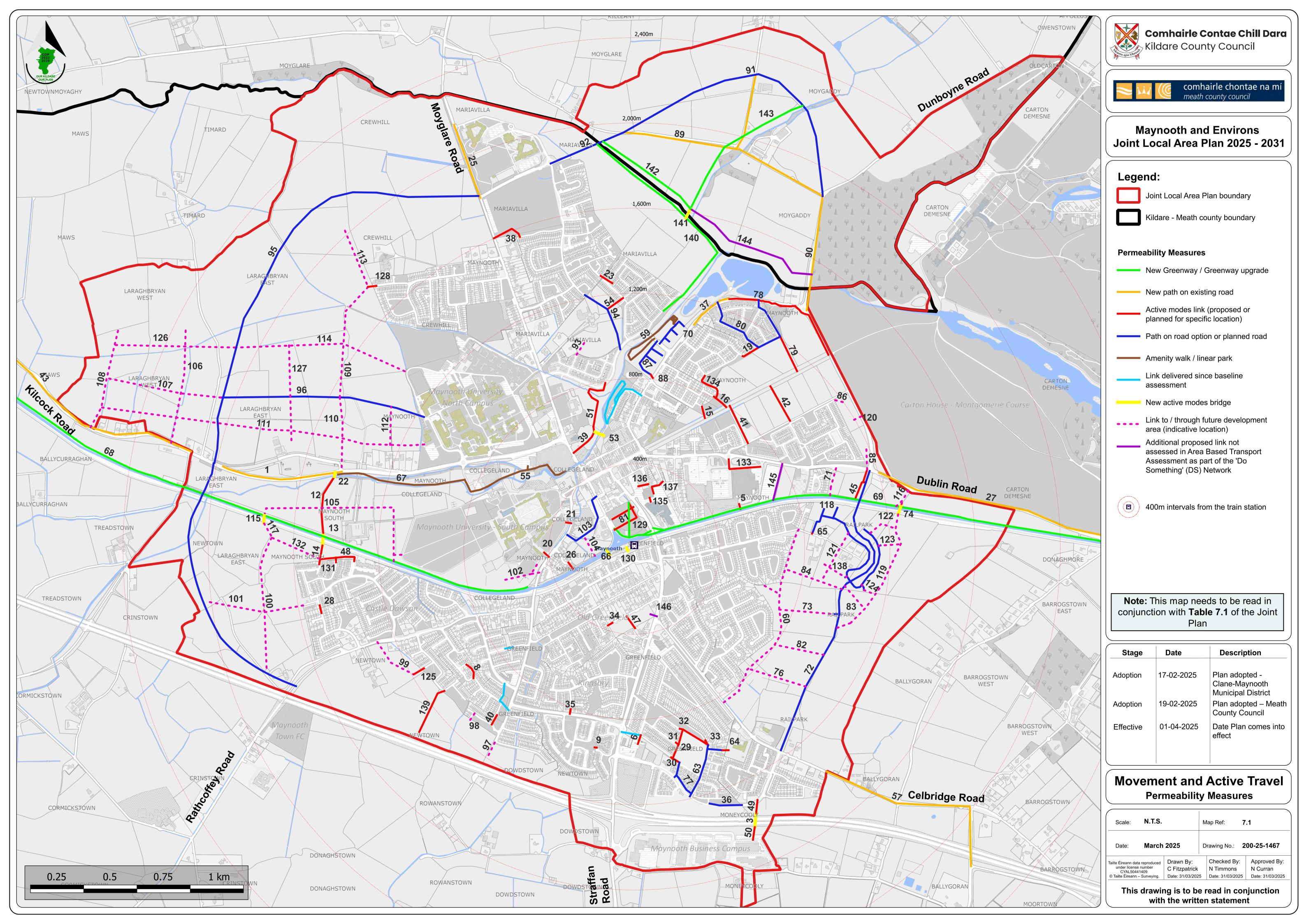


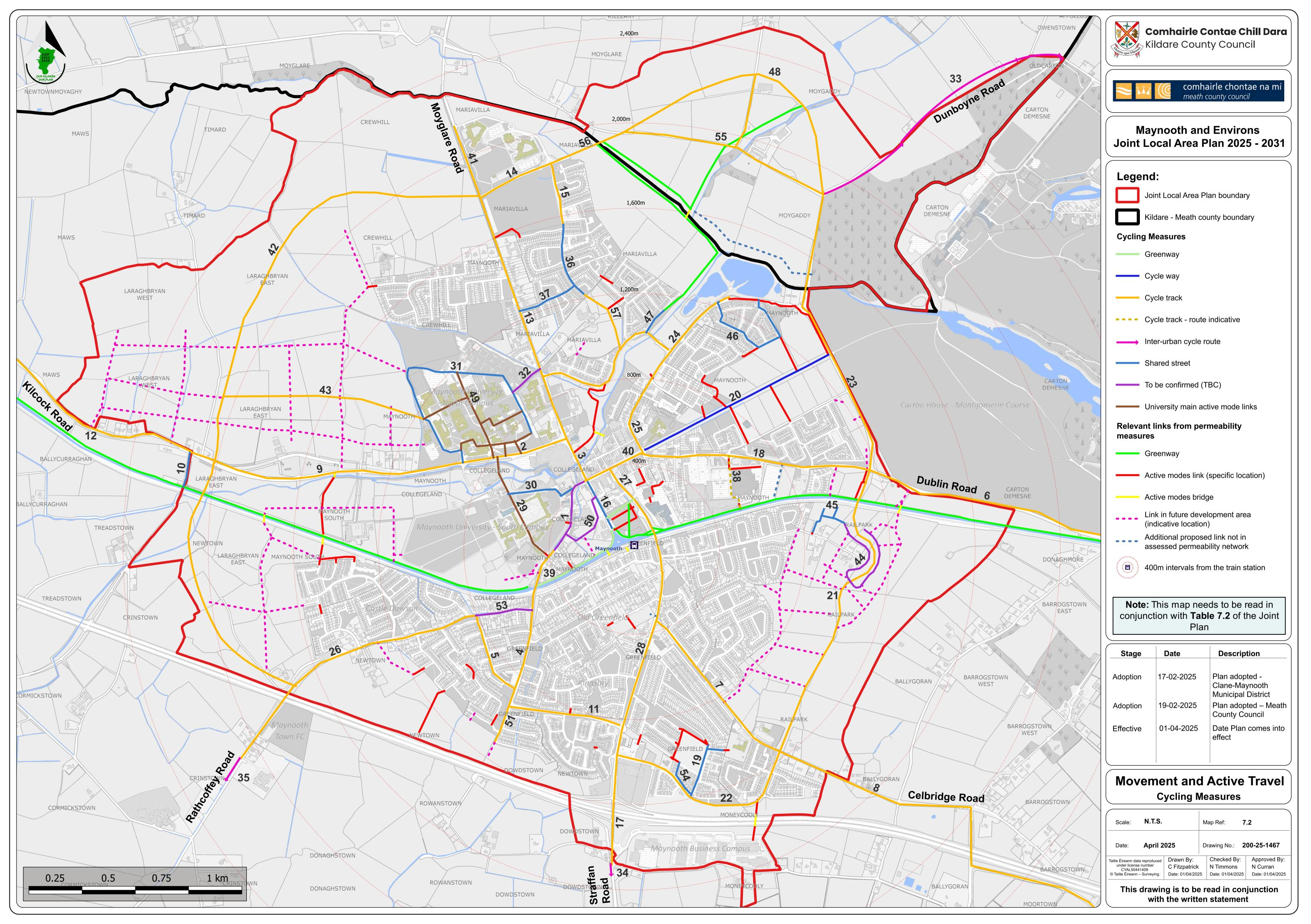
Maps

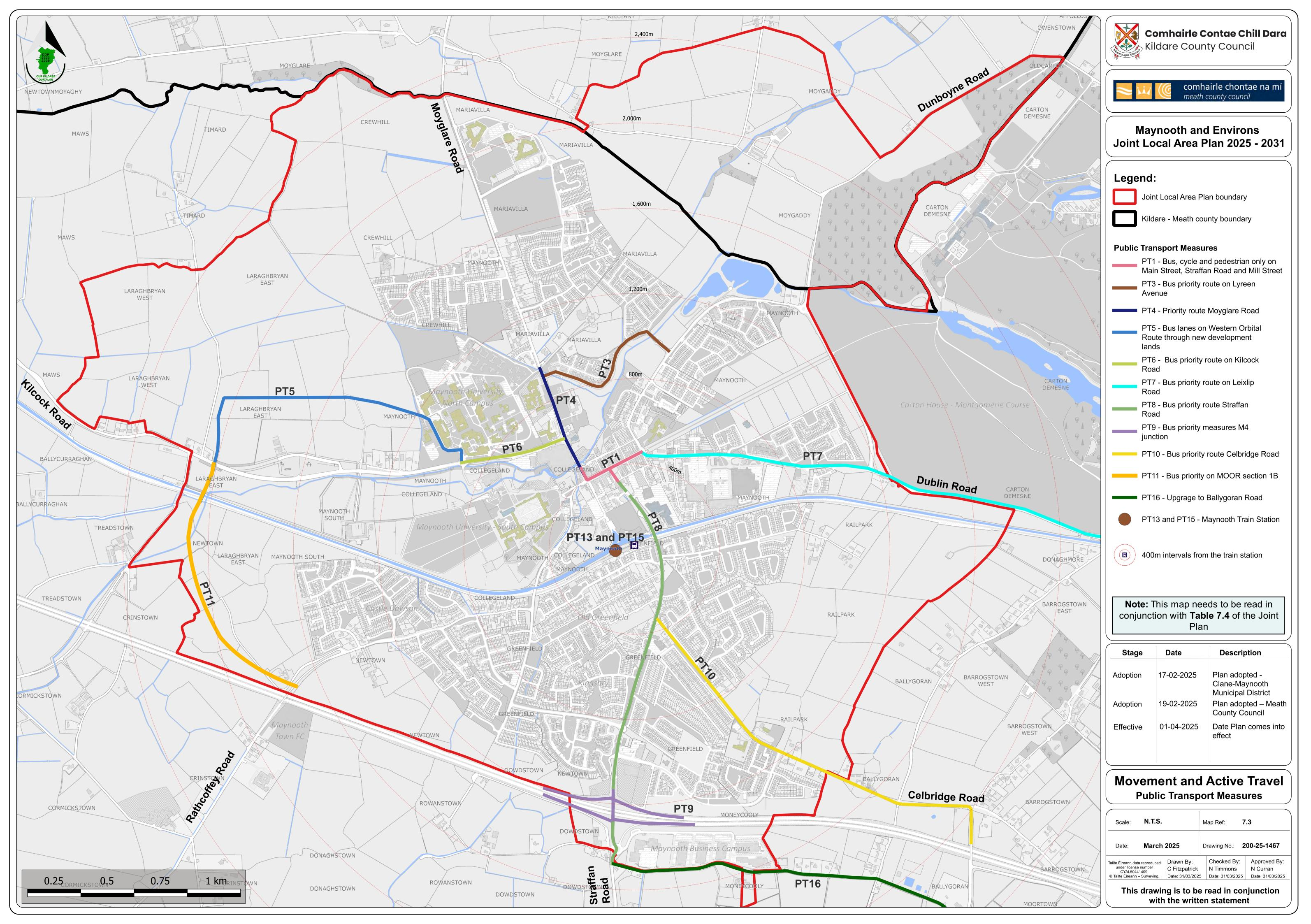
Map 5.1	Homes and Communities – Strategic Open Space
Map 7.1	Movement and Active Travel – Permeability Measures
Map 7.2	Movement and Active Travel – Cycling Measures
Map 7.3	Movement and Active Travel – Public Transport Measures
Map 7.4	Movement and Active Travel – Road Measures
Map 7.5	Movement and Active Travel – Parking Measures
Map 8.1	Built Heritage and Archaeology
Map 8.2	Built Heritage and Archaeology – Town Centre
Map 9.1	Green and Blue Infrastructure

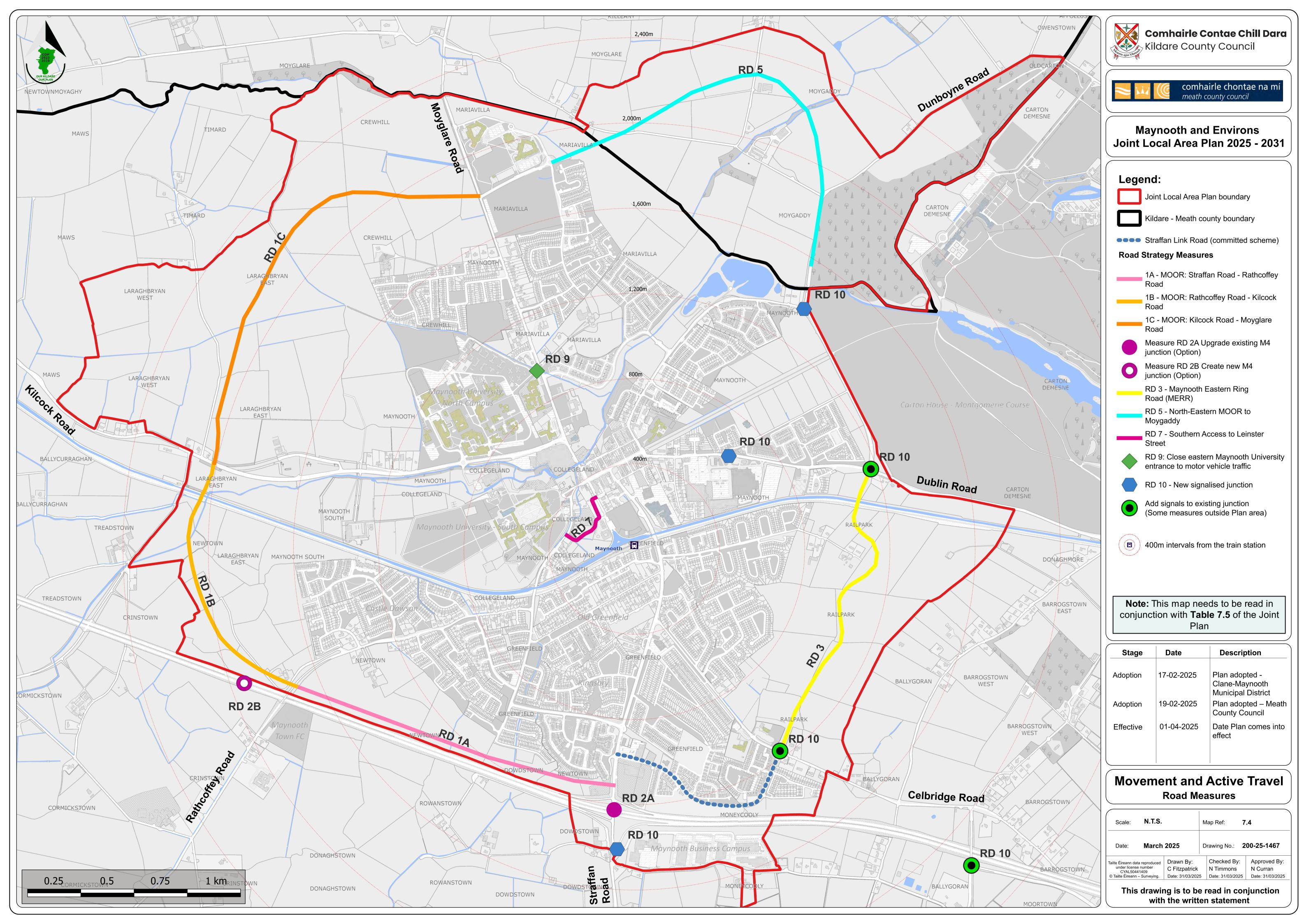


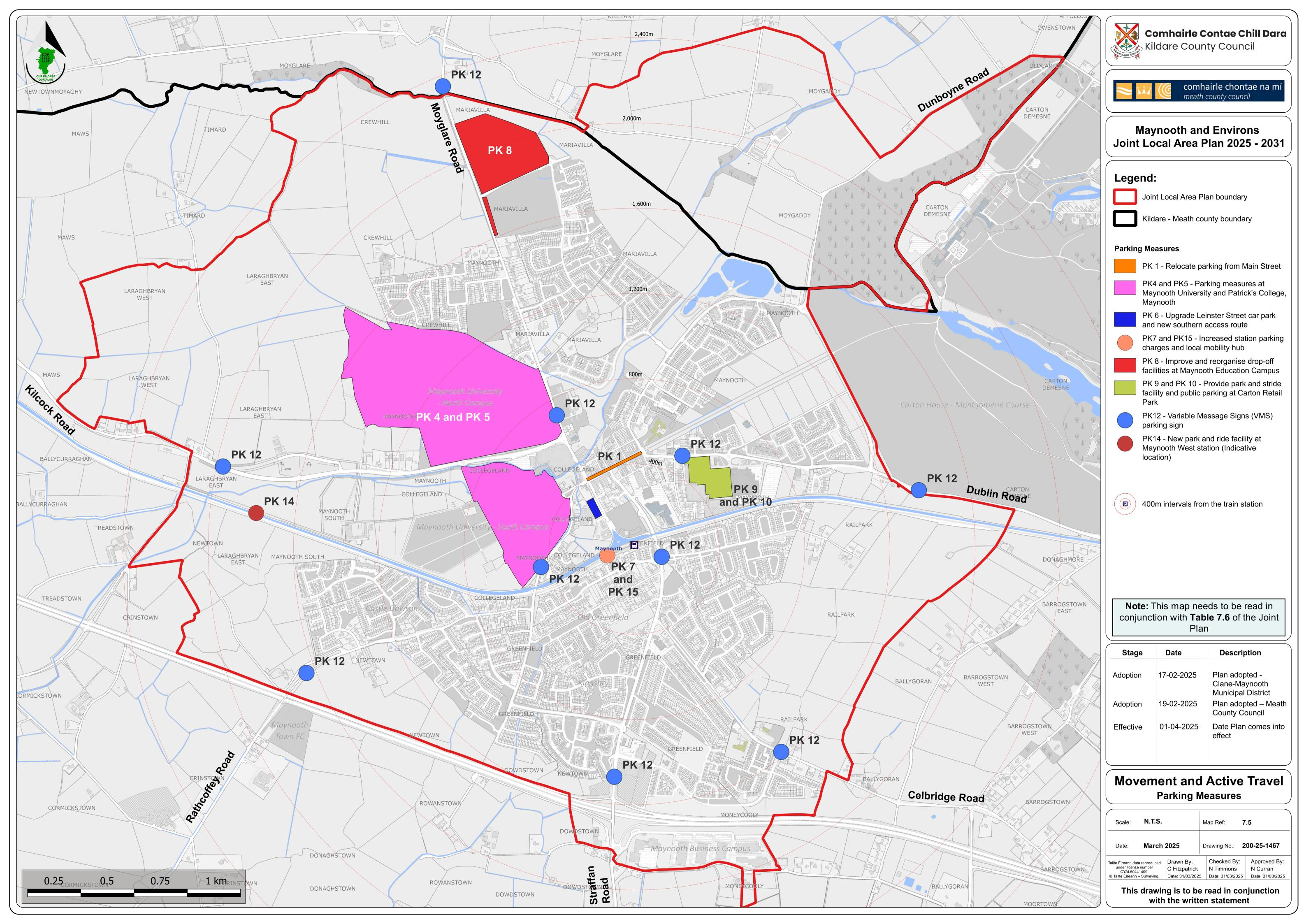


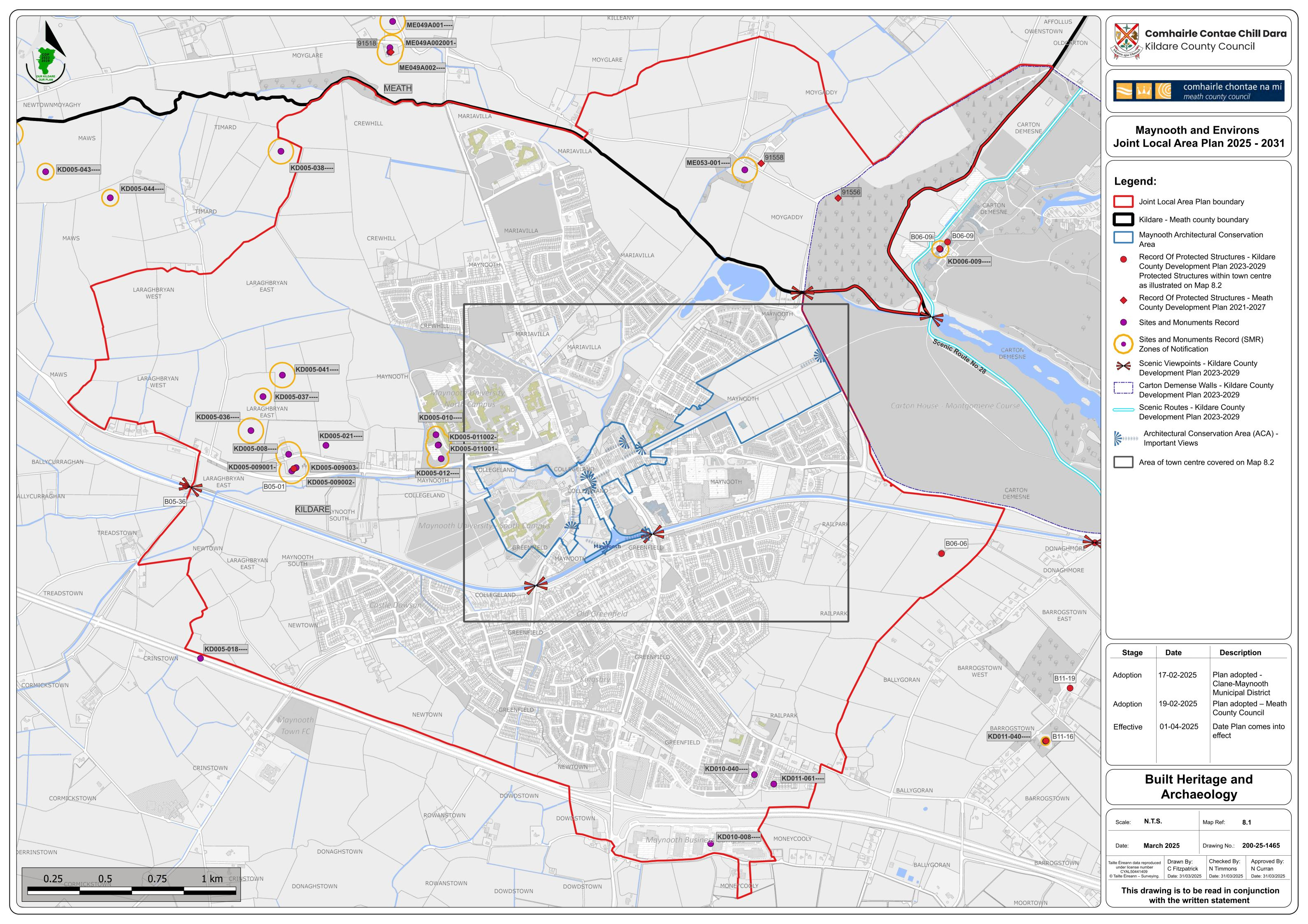


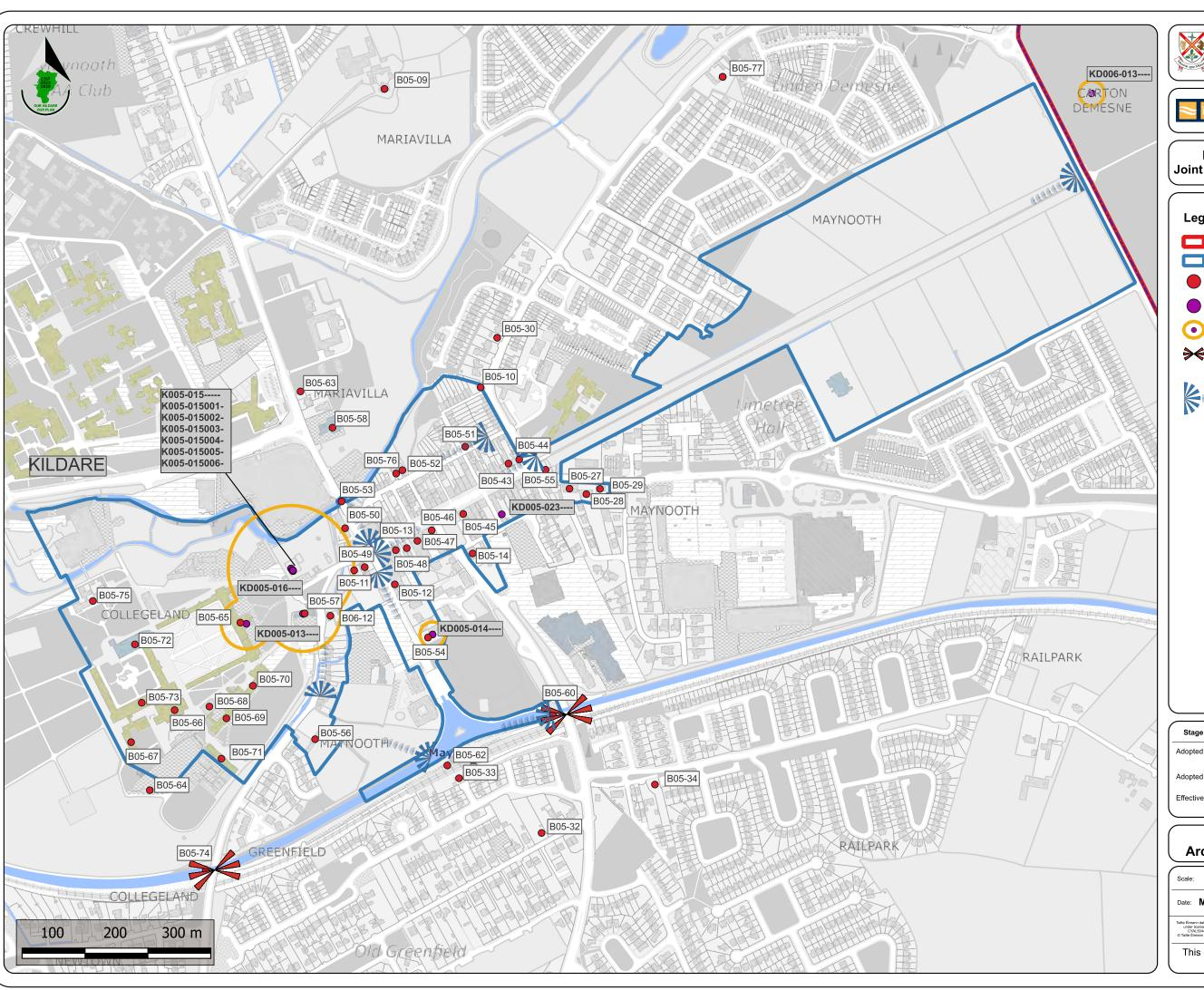
















Maynooth and Environs Joint Local Area Plan 2025 - 2031



Joint Local Area Plan boundary



Maynooth Architectural Conservation Area Record of Protected Structures - Kildare



County Development Plan 2023-2029 Sites and Monuments Record (SMR)



Sites and Monuments Record (SMR) Zones of Notification



Scenic Viewpoints - Kildare County
Development Plan 2023-2029



Architectural Conservation
Area (ACA) - Important Views

Stage	Date	Description
Adopted	17-02-2025	Plan adopted - Clane-Maynooth Municipal District
Adopted	19-02-2025	Plan adopted – Meath County Council
Effective	01-04-2025	Date Plan comes into effect

Built Heritage and Archaeology - Town Centre

	Scale: N.T.S.			Map Ref: 8.2			
	Date: March 2025		Drawing No.: 200-25-1465				
			Drawn By:	Checked	Bv:	Approved By:	

This drawing is to be read in conjunction with the written statement

